
SURREY HEATH BOROUGH COUNCIL

Submission Surrey Heath Local Plan (2019-2038)

Proposed Policy Map Changes



February 2025

Surrey Heath Borough Council Knoll Road, Camberley GUI5 3HD planning.consultation@surreyheath.gov.uk



Our aim is to publish documents that are as accessible as possible. However, if you use assistive technology (such as a screen reader) and need a version of this document in a more accessible or alternative format, please email planning.consultation@surreyheath.gov.uk, or call our Contact Centre on 01276 707100.

Please tell us what format you need. It will help us if you say what assistive technology you use.



Page 3 of 7

Contents

C^{c}	ontents	3
١.	Introduction	4
	Policy Map Changes	
۷.	PMCI – Amendment to IN6 boundary at Broom Lane Allotments	
	•	
	PMC2 – IN6 Proposed Deletion at Riverside Way	'



Page 4 of 7

I. Introduction

- 1.1. The Policy Map changes set out below are proposed for discussion during the Local Plan Examination process.
- 1.2. They have not been subject to consultation.



2. Policy Map Changes

PMCI – Amendment to IN6: Green Spaces boundary at Broom Lane Allotments

2.1. PMC1 sets out a mapping amendment to the area covered by IN6 at the Brooms Lane allotments. The area covered by IN6 (see figure 1) will be reduced as set out in figure 2. This amendment is proposed to reflect the correct area of the allotment site.

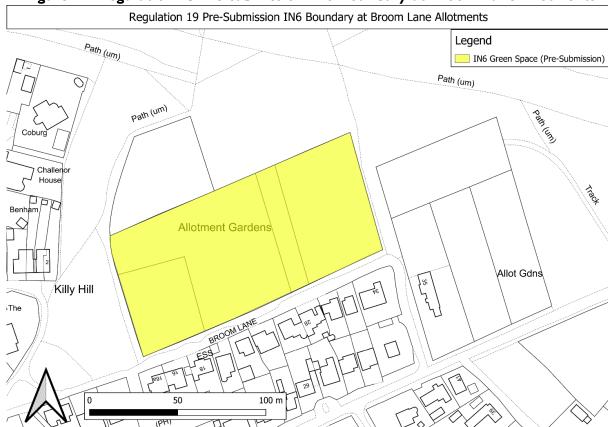


Figure I - Regulation 19 Pre-submission IN6 Boundary at Broom Lane Allotments



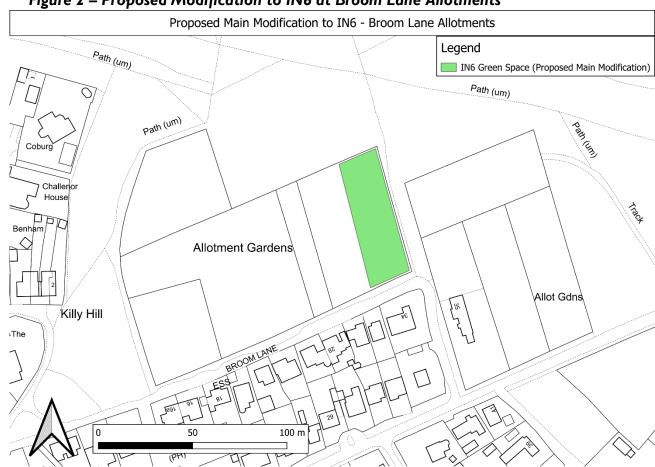


Figure 2 - Proposed Modification to IN6 at Broom Lane Allotments



PMC2 – IN6: Green Spaces, Proposed Deletion at Riverside Way

2.2. PMC2 proposes to delete the IN6 designation of 'Riverside Way' as Green Space (see figure 3), to address an error in the approach to its original designation.

Figure 3 – Proposed Modification to IN6 at Riverside Way



